



Water Trail Etiquette

- Use of launch and landing sites along the water trail is a privilege. Please respect all rules of use.
- Many access sites are located in neighborhoods with limited street parking. Please obey all traffic regulations and respect the rights of nearby property owners.
- Always give the right of way to beachcombers, sunbathers, swimmers, divers, and those on foot as you prepare to launch or land. Be respectful of people fishing. Give fishing lines a wide berth
- Your actions can degrade wetlands and sensitive areas. Please obey all posted rules and be a good steward of the shores.

Water Safety

- Following is a partial list of laws and suggestions. For a complete listing of safety regulations, please consult the Washington Boaters' Guide: Rules, Regulations, & Safety Afloat, available free from the WA State Boating Program (360.902.8551)
- Federal and state laws require that all boats carry a U.S. Coast Guard approved life jacket (personal flotation device) for every person on board. Children twelve years and younger are required by law to wear their life jackets at all times.
- 💧 Federal law requires that all boats carry a US Coast Guard approved signaling device such as a whistle or air horn at all times.
- Federal law requires all boats to be lit in the dark, dusk, or fog. A flashlight is acceptable on a rowboat, kayak or canoe.
- Seaplanes are common on Lakes-To-Locks waterways. Stay clear of terminal landing areas and be mindful of air traffic.
- Always wear bright clothing, use a dry bag to protect extra clothing and valuables, and bring plenty of water.
- Avoid stopping in areas of concentrated boat traffic.
- Use your paddle to get the attention of someone who doesn't see you.
- Turn into large wakes to avoid a rollover.
- If you are on a collision course, make exaggerated course corrections.
- For emergencies on the water: contact the Seattle Harbor Patrol 206.684.4071, dial 911, or contact the US Coast Guard 206.217.6000 or #CG from a cellular phone

LAKES-TO-LOCKS WATER TRAIL

The Lakes-To-Locks Water Trail is a Community Millennium Trail

West Lake Washington and SITE NAME	TYPE OF SITE	MAP LOCATION	Address	LAND MANAGER	PARKING	RESTROOMS	SITE MATERIA
	-						
Matthews Beach Park	•	E3	9300 51st Ave NE	Seattle Parks	Y	Y	BL-S
Magnuson Park - Tower		F4	6500 Sand Point Way NE	Seattle Parks	Y	Y	BL-G
Magnuson Park Boat Ramp		F4	6500 Sand Point Way NE	Seattle Parks	Y	S	R,F
Magnuson Park - South	•	F4	6500 Sand Point Way NE	Seattle Parks	Y	D	BL-G
Belvoir Place	•	E5	3659 42nd Avenue NE	Seattle Parks	L	N	- F
UW Waterfront Activities Center	•	E5	E12 Parking Lot	University of Washington	Y	Y	F
McCurdy Park (MOHAI)	•	E5	2161 E Hamlin St	Seattle Parks	Y	Y	BL-M
WA Park Arboretum	•	E5	E Foster Island Road	Seattle Parks	Y	N	BL-G
E Madison Street Dock		E6	End of E Madison St	Seattle Parks		D	HF
E Lee Street	•	E6	End of E Lee St	Seattle Parks	L	N	BL-S
E Highland Street	•	E6	End of E Highland St	Seattle Parks	L	Ν	BL-S
E Prospect Street	•	E6	End of E Prospect St	Seattle Parks	L	N	BL-M
E Harrison Street	•	E6	End of E Harrison St	Seattle Parks	L	Ν	BL-S
Leschi Park	•	E7	201 Lakeside Ave S	Seattle Parks	Y	D	F
S King Street	•	E7	End of S King St	Seattle Parks	L	Ν	BL-G
S Charles Street	•	E7	End of S Charles St	Seattle Parks	L	Ν	BL-G
S Norman Street	•	E7	End of S Norman St	Seattle Parks	L	Ν	BL-G
Day Street Park	•	E7	Lakeside Ave S at I-90	Seattle Parks	Y	S	BL-M,R
*Mount Baker Rowing & Sailing	•	E8	3800 Lake Washington Blvd S	Seattle Parks	Y	Y	F
Stan Sayers Park		E8	3808 Lake Washington Blvd S	Seattle Parks	Y	Y	R
Adams Street	•	E8	End of S Adams St	Seattle Parks	L	Ν	BL-G
Ohler's Island		F8	4500 Lake Washington Blvd S	Seattle Parks	A	Y	BL-S
Ferdinand Street	•	F9	End of S Ferdinand St	Seattle Parks	Y	Ν	BL-G
Andrews Cove	•	F9	5898 Lake Washington Blvd S	Seattle Parks	N	Y	BL-G
North Bailey Peninsula		F8	5898 Lake Washington Blvd S	Seattle Parks		Y	BL-G
South Seward Park	•	F9	5898 Lake Washington Blvd S	Seattle Parks	Y	D	BL-G
Martha Washington Park	•	F9	6612 57th Ave S	Seattle Parks	Ν	Ν	BL-G
Atlantic City - North	•	Fio	9026 Seward Park Ave S	Seattle Parks	Y	Y	BL-S
Atlantic City Boat Ramp		Fio	9026 Seward Park Ave S	Seattle Parks	Y	Y	R,F
Portage Bay, Lake Union, † Site Name	the Ship Canal, a Type of Site	nd Salmon Bay to Map Location	o the Hiram M. Chittenden Address	Locks Land Manager	Parking	Restrooms	Site Materia
UW Waterfront	•	D5	Sı2 Parking Lot	University of Washington	Ν	Y	BL-G
E Edgar Street	•	D5	End of E Edgar St	Seattle Parks	L	Ν	BL-G
	•	D5	End of E Hamlin St	Seattle Parks	L	Ν	BL-G
E Hamlin Street	-		End of E Shelby St	Seattle Parks	L	Ν	BL-G
E Shelby Street		D5	LING OF L SHELDY ST	Scutterunts	-		
E Shelby Street	•	D5	3320 Fuhrman Ave E	Seattle Parks	L	Ν	F
	•	D5	• •				
E Shelby Street South Passage Point Park Thalilali Park	• • •	D5 D5	3320 Fuhrman Ave E	Seattle Parks Dept. of Natural Resources	L Y	N N	F
E Shelby Street South Passage Point Park Thalilali Park Waterway #17	•	D5 D5 D5	3320 Fuhrman Ave E Waterway #15, 4th Ave NE Eastern Ave N	Seattle Parks Dept. of Natural Resources Dept. of Natural Resources	L Y Y	N N N	F BL-S BL-M
E Shelby Street South Passage Point Park Thalilali Park Waterway #17 Sunnyside Boat Ramp	• • • • • • • • • • • • • • • • • • • •	D5 D5 D5 D5	3320 Fuhrman Ave E Waterway #15, 4th Ave NE Eastern Ave N 2301 NE Northlake Wy	Seattle Parks Dept. of Natural Resources Dept. of Natural Resources Seattle Parks	L Y Y Y	N N N S	F BL-S BL-M R
E Shelby Street South Passage Point Park Thalilali Park Waterway #17 Sunnyside Boat Ramp Waterway #18	• • • • • • • • • • • • • • • • • • • •	D5 D5 D5 D5 D5 D5	3320 Fuhrman Ave E Waterway #15, 4th Ave NE Eastern Ave N 2301 NE Northlake Wy Corliss Ave N	Seattle Parks Dept. of Natural Resources Dept. of Natural Resources Seattle Parks Dept. of Natural Resources	L Y Y Y Y	N N S N	F BL-S BL-M R BL-M
E Shelby Street South Passage Point Park Thalilali Park Waterway #17 Sunnyside Boat Ramp		D5 D5 D5 D5	3320 Fuhrman Ave E Waterway #15, 4th Ave NE Eastern Ave N 2301 NE Northlake Wy	Seattle Parks Dept. of Natural Resources Dept. of Natural Resources Seattle Parks	L Y Y Y	N N N S	F BL-S BL-M R

D6

D6

D6

D6

The Washington Water Trails Association Water (WWTA) and the National Park Service Rivers and Trails Program worked with fourteen Trai local partners to launch the Lakes-To-Locks Water Trail during the summer of 2000. If Partners you are interested in playing a part in the stewardship of this unique blue trail, please call WWTA at 206.545.9161, or contact any of the partners listed below.

())	City of Seattle Parks & Recreation 100 Dexter Avenue North Seattle, WA 98109-5199
the City of Seattle	206.684.4075 www.cityofseattle.net/parks
Making Kirkland the Place to Be	City of Kirkland Parks & Community Services 123 5th Avenue Kirkland, WA 98033-6189 425.828.1218 www.ci.kirkland.wa.us
	Washington Fish and Wildlife 16018 Mill Creek Blvd. Mill Creek, WA 98012 425.775.1311 www.wa.gov/wdfw
WOODINVILLE	City of Woodinville Parks & Recreation 17301 133rd Ave. NE Woodinville, WA 98072 425.489.2700 www.ci.woodinville.wa.us
REAL OF WAG BILLO	City of Bothell Parks and Recreation 18305 101st Avenue NE Bothell, WA 98011-3499 425.486.7430 www.ci.bothell.wa.us
CITY OF HARD NO.	City of Redmond Parks and Recreation 15965 NE 85th Street Redmond, WA 98073 425.556.2300 www.ci.redmond.wa.us
City of Bellevue	City of Bellevue Parks and Community Services P.O. Box 90012 Bellevue, WA 98009-9012 425.452.6881 www.ci.bellevue.wa.us
AND RECREMENTED	City of Mercer Island Parks and Recreation 8236 SE 24th Street Mercer Island, WA 98040 206.236.3545 www.ci.mercer-island.wa.us
	City of Renton Parks Administration 1055 South Grady Way Renton, WA 98055 425.430.6600 www.ci.renton.wa.us
ISSA UM	City of Issaquah Parks and Recreation 301 Rainier Blvd. S. Issaquah, WA 98027-1307 425.837.3318 www.ci.issaquah.wa.us
KING CQUNTY PARK SYSTEM	King County Park System Luther Burbank Park 2040 84th Avenue SE Mercer Island, WA 98040 206.296.7643 www.metrokc.gov/parks
WASHINGTON Provide	Washington State Parks 2840 Riverwalk Dr. SE Auburn, WA 98002-8207 253.931.3907 www.parks.wa.gov
Port of Seattle	Port of Seattle P.O. Box 1209 Seattle, WA 98111 206.728.3194 www.portseattle.org/portandyou
US Army Corps of Engineers ® Seattle District	Army Corps of Engineers Seattle District P.O. Box 3755 Seattle, WA 98124-2255 206.764.3443 www.nws.usace.army.mil
	WEST SECTION MAP including Seattle Shoreline Connections
	LAKES-TO-LOCKS

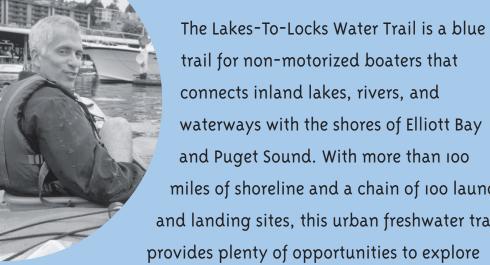
- Hints & Hazards
- North Lake Washington: This is an area where seaplanes land and take off. Stay clear of the terminal area.
- Lake Washington Floating Bridges: Both the Evergreen (SR520) and Mercer Island (I-90) bridges float on pontoons. You can travel under them only near the shore, where the bridge deck leaves the floating portion to connect with the land portion of the highway. Watch for reflected waves on the windward side.
- Seattle Parks: It is unlawful to land any watercraft upon any park except in designated areas.
- **•** Montlake Cut: The 'cut' between Portage Bay and Union Bay (by the University of Washington) is very narrow with steep concrete sides. Watch for reflected waves in this area.
- South Lake Union: This is an area where seaplanes land and take off. Avoid dawdling in the landing area (and watch the sky). Be aware that Thursdays during the summer the 'Duck Dodge' is held in Lake Union, resulting in a crush of sailboats having a good time.
- The Ship Canal: Tugboats and barges traverse this waterway, as do large motorboats and launches. In addition, there are a number of blind areas and tight spots. So, remain vigilant and avoid sudden changes in direction or cutting across traffic lanes.
- Hiram M. Chittenden Locks: You will be directed to enter one of two locks and secure your boat by Army Corps of Engineers staff. Kayaks should have 50 feet of line. Canoes need two, 50 foot lengths of line for the bow and stern.

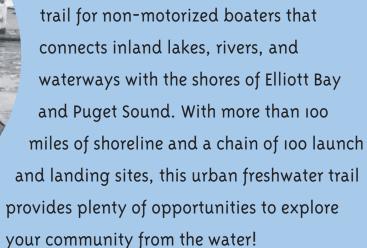
Additional Information

- Hiram M. Chittenden Locks Visitor Center 206.783.7059
- Friends of Street Ends: contact Karen Daubert 206.726.8919
- Boatless in Seattle: Getting on the Water in Western Washington Without Owning a Boat, by Sue Muller Hacking, Sasquatch Books, 1999
- Seattle's Lakes, Bays & Waterways: Afoot & Afloat Including the Eastside, by Marge and Ted Mueller, The Mountaineers Books, 1998

Welcome to the

LAKES-TO-LOCKS WATER TRAIL







6th Avenue W	•	С5	End of 6th Ave W	Seattle Parks	L	Ν	BL-M	
14th Avenue NW Boat Ramp		C5	4400 14th Ave NW	Seattle Parks	Y	S	F, R	-
Fishermen's Terminal	•	C5	1735 W Thuman St	Port of Seattle	Y	Y	F	
24th Avenue NW	•	B5	End of 24th Ave NW	Seattle Parks	L	Ν	F	
Puget Sound and Elliott Bay S	horeline Con	nections	THE SITES BELOW ARE NOT	PART OF THE LAKE	S-TO-LOCKS W	ATER TRAIL		
SITE NAME	Type of Site	MAP LOCATION	Address	Land Manager	PARKING	Restrooms	SITE MATERIAL	-
Richmond Beach Park		Ві	off NW 190th St	Shoreline Parks	Y	Y	BL-S	
Carkeek Park		C3	950 NW Carkeek Park Rd	Seattle Parks		D	BL-S	-
Golden Gardens Park		B3	8499 Seaview Pl NW	Seattle Parks	Y	Y	BL-S	_
Eddie Vine Boat Ramp		Β4	8001 Seaview Ave NW	Seattle Parks	Y	Y	R,F	_
Shilshole Bay Marina Visitor's Pier A/B	•	В4	7001 Seaview Ave NW	Port of Seattle	Y	Y	F	-
NW 65th Street		Β4	End of NW 65th St	Seattle Parks	Y	Ν	BL-S	_
Gilman Avenue W	•	B5	End of Gilman Ave W	Seattle Parks	L	N	BL-G	_
Discovery Park		A5	3801 W Government Wy	Seattle Parks		D	BL-S	_
32nd Avenue W	•	B6	End of 32nd Ave W	Seattle Parks	L	N	BL-S/G	_
Bell Street Pier 66	•	C7	2203 Alaskan Wy	Port of Seattle	L	Y	HF	-
Washington Street Boat Dock		D7	Alaskan Way S & S Washington	Seattle Parks	L	Ν	F	_
Seacrest Park South - Pocket Beach #3	•	C7	1660 Harbor Ave SW	Seattle Parks	Y	Y	BL-G	_
Seacrest Marina		C7	1660 Harbor Ave SW	Seattle Parks	Y	Y	F	
Seacrest Park North — Pocket Beach #1	•	C7	1660 Harbor Ave SW	Seattle Parks	Y	D	BL-G	_
Don Armeni Boat Ramp		C7	1228 Harbor Ave. SW	Seattle Parks	Y	Y	R,F	
Alki Beach Park East		B8	53rd and 55th Avenue SW	Seattle Parks	L	N	BL-S	
Alki Beach Park West		B8	64th Place SW	Seattle Parks	L	Y	BL-S	
Constellation Park and Marine								
Reserve at Richey Viewpoint	•	B8	63rd Ave SW and Beach Dr SW	Seattle Parks	L	Ν	BL-S/G	
Cormorant Cove Park	•	B8	3701 Beach Dr SW	Seattle Parks	L	Ν	BL-S	
Andover Place Park		B8	4000 Beach Dr SW	Seattle Parks	L	N	BL-G	
Weatherwatch Park	•	B8	SW Carroll St	Seattle Parks	L	Ν	BL-G	
Lowman Beach Park	•	B9	7017 Beach Dr SW	Seattle Parks	L	Ν	BL-G	
Lincoln Park	•	Віо	8011 Fauntleroy Wy SW	Seattle Parks	Y	Y	BL-S/G	
Fauntleroy Cove Park	•	Вю	9100 Fauntleroy Ave SW	Seattle Parks	L	Ν	BL-S	
SW Brace Point Drive		Віо	End of SW Brace Point Dr	Seattle Parks	L	Ν	BL-G	

End of Yale Ave N

1001 Fairview Ave N

End of Farview Pl N

1000 Valley St

Seattle Parks

Dept. of Natural Resources

Dept. of Natural Resources

Seattle Parks

N

L

L

Y

Ν

Ν

Ν

F

F

BL-M

Duwamish River Connections							
Site Name	Type of Site	MAP LOCATION	Address	Land Manager	Parking	Restrooms	SITE MATERIAL
Duwamish Waterway Park	•	D9	7900 10th Ave S	Seattle Parks	L	Ν	BL-M
ist Avenue S Boat Ramp		D9	103 S River St	Seattle Parks	N	N	R
Diagonal Avenue S	•	D8	End of Diagonal Ave S	Port of Seattle	Y	S	BL-S/M
Terminal 105 Viewpoint	•	C8	4700 W Marginal Way SW at SW Edmunds	Port of Seattle	L	S	BL-M
Spokane Street	•	D8	end of Spokane St	Seattle Parks	Y	N	BL-G
Jack Perry Memorial							
Viewpoint (Terminal 30)	•	D7	4750 Diagonal Ave S	Port of Seattle	Y	Ν	BL-M
Green Lake Boating							
Site Name	TYPE OF SITE	MAP LOCATION	Address	Land Manager	PARKING	Restrooms	SITE MATERIAL
*Small Craft Center	•	D4	5900 W Green Lake Wy N	Seattle Parks	Y	Y	F
NE 63rd Street		D4	6401 Greenlake Wy N	Seattle Parks	L	Y	BL-M
East Cove	•	D4	7201 E Green Lake Dr N	Seattle Parks	Y	D	BL-S
NW of Duck Island		D4	7250 W Greenlake Dr N	Seattle Parks	Y	D	BL-M

Type of Launch or Landing Site

Yale Avenue N

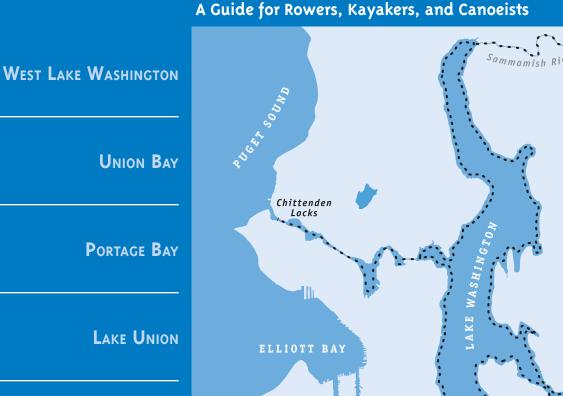
Waterway #5

Yale Street Landing

South Lake Union Park

Parking, Restrooms, Classes, Site Materia

WATER TRAIL



This map is not intended for navigational use.

Design and production of the Lakes-To-Locks Water Trail Maps made possible by the National Park Service Rivers and Trails Program, Seattle Parks and Recreation Department, Washington State Parks and Recreation Commission Boating Programs, and the generous support of Washington Water Trails Association members.

Graphic Design: Mark MacKay, Northwest Interpretive Association

Printed on recycled paper

Hand-Carried, Non-Motorized Site owners will be placing signs to show where you can launch non-motorized boats. Please stay within these designated zones. Maximum time allowed for stopping at shoreline sites is 2 hours, unless otherwise posted.

Water Access Only These sites may be used only for stopping and resting. There is no access from the shore for launching boats, and no parking is available on site. Please do not begin or end your trip at these sites.

Boat Ramp

These ramps are used primarily by powerboats, however non-motorized boats can use them. Maximum time allowed for tie-up at public boat ramps is 15 minutes. A fee for use may be required.

Parking **Y** = Yes, parking available **N** = No parking available **L** = Less than ten spaces available ▲ = Water Access Only Restroom Y = Flush toilets available **N** = No sanitary facilities available **S** = Sanican or similar device available **D** = Over .25 mile away -S = Seasonal availability

Site Material **HF** = High Float, a floating dock whose surface is one foot or more from the water **F** = Floating dock whose surface is less than one foot from the water **R** = Boat ramp BL = Beach launch **-S** = Sandy shore -M= Mud shore -G = Gravel/Rocky Shore Public Boating Public boating classes at these sites



THE SHIP CANAL

SALMON BAY

National Park Service **Rivers and Trails Program** 909 First Avenue Seattle, WA 98104 206.220.4116 www.nps.gov/rtca/